

CASPER Calgary Automated Survey Plan Evaluation and Reporting

Subdivision Plan

CASPER_sample_adj.dwg

Summary		
Verification Date: Verfication Completed: Number of Errors: Number of Warnings: Community:	April 8, 2014 12:19:16 PM 1 2 SOUTH FOOTHILLS;SECTION 23	
OVERALL STATUS:	Failed	

Location

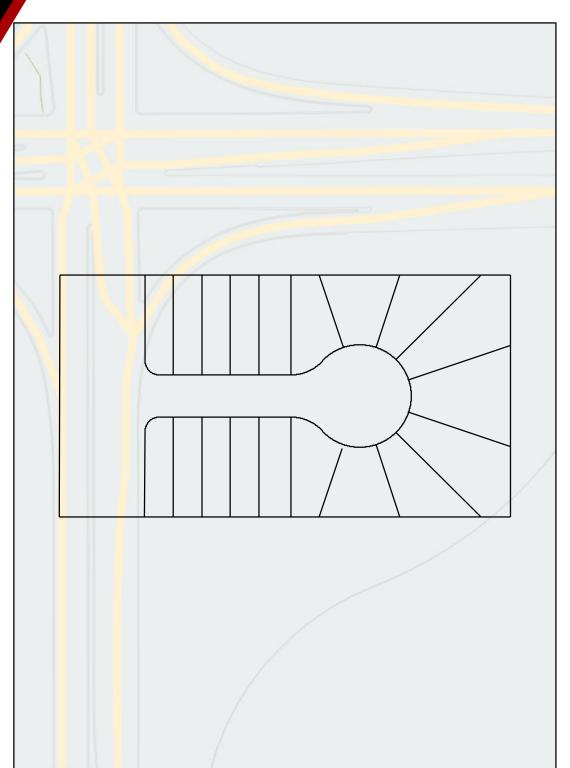
City	Result	ATS Section(s)	Message
Calgary			Plan has been successfully located within a valid City of Calgary ATS section. Please confirm plan location against City base map.

Layer

Туре	Result	Layer	Message
Mandatory Layers	Passed	8 17 22	All mandatory layers are available.
Optional Layers	Info		Optional layers 1,4,5,7,16,23,25 are missing. These should exist prior to final submission, if applicable to this plan.

Content

Туре	Result	Layer	Message
Plan Outline	Passed	8	Plan outline is complete.
Block Lines	Passed	17	Block lines are complete.
Lot Lines	Failed	24/17	Lot/block line connectivity error detected on one or more lines. See Lot Lines page for details. This must be corrected prior to final submission.
Block Numbers	Passed	20	Every block has a block number.
Lot Numbers	Warning	19	Lot numbers are not available for one or more lots, or multiple lot numbers exist for one or more lots. Note that this may be the result of lot line connectivity errors. See Lot Numbers page for details. This should be corrected prior to final submission.
Dimensions	Warning	22	Line has incorrect or missing dimension. Note this may be due to linework issues. See dimensions page for details. This may need to be corrected prior to final submission.



ISC: Protected

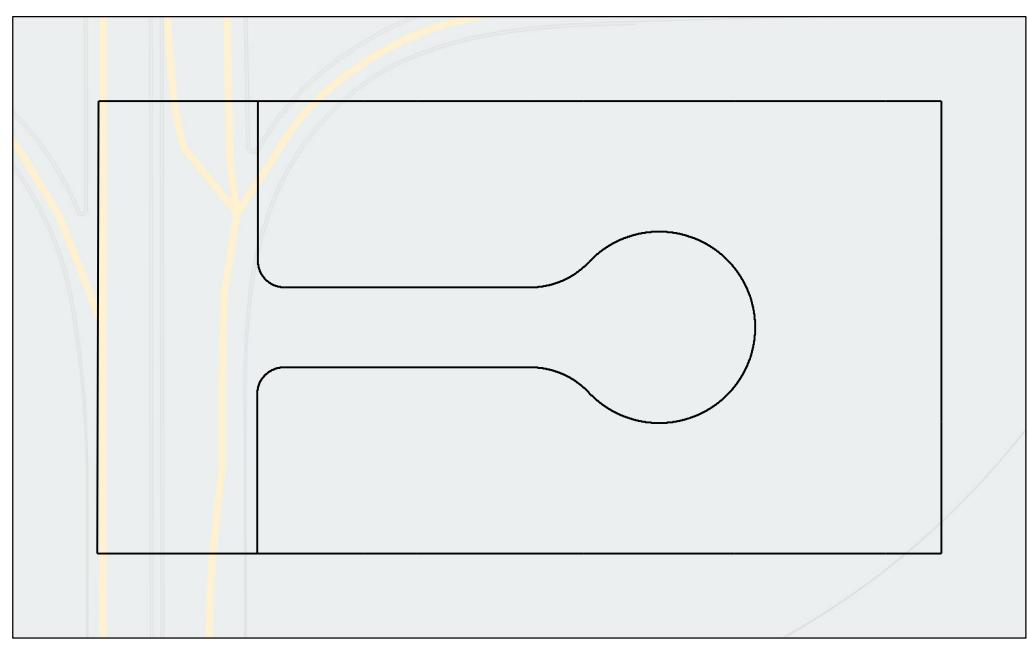
THE CITY OF CALCARY Proudly serving a great city	CASPER Calgary Automated Survey Plan Evaluation and Reporting Affected Parcel Information		
Address	Legal Description	Land Use Designation	
5300 86 AV SE	9711799;1;1	I-G	





Passed Plan outline is complete.

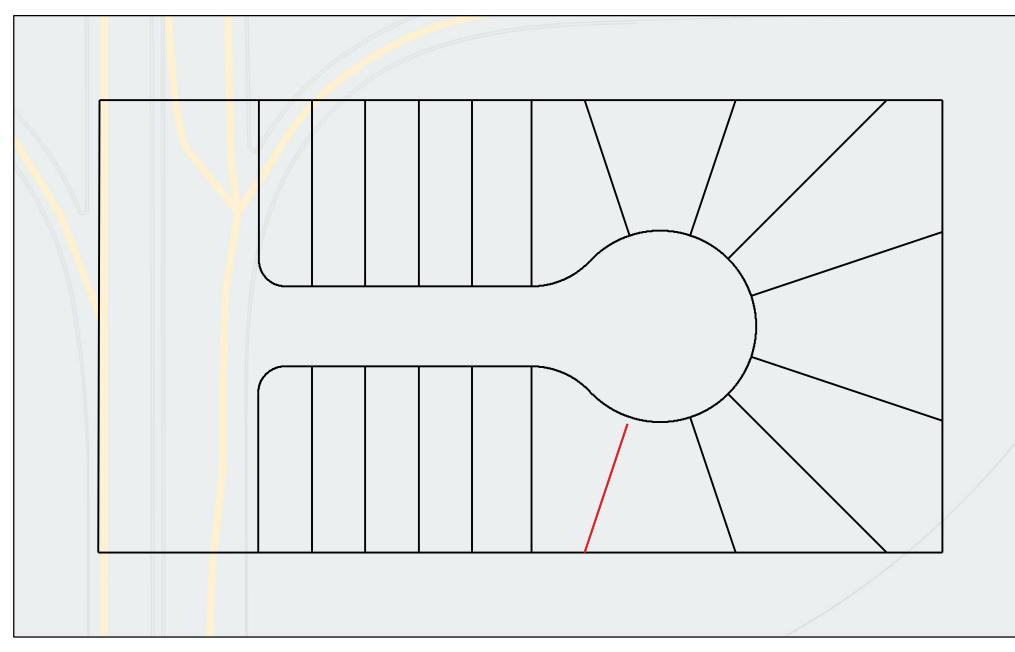






Passed Block lines are complete.



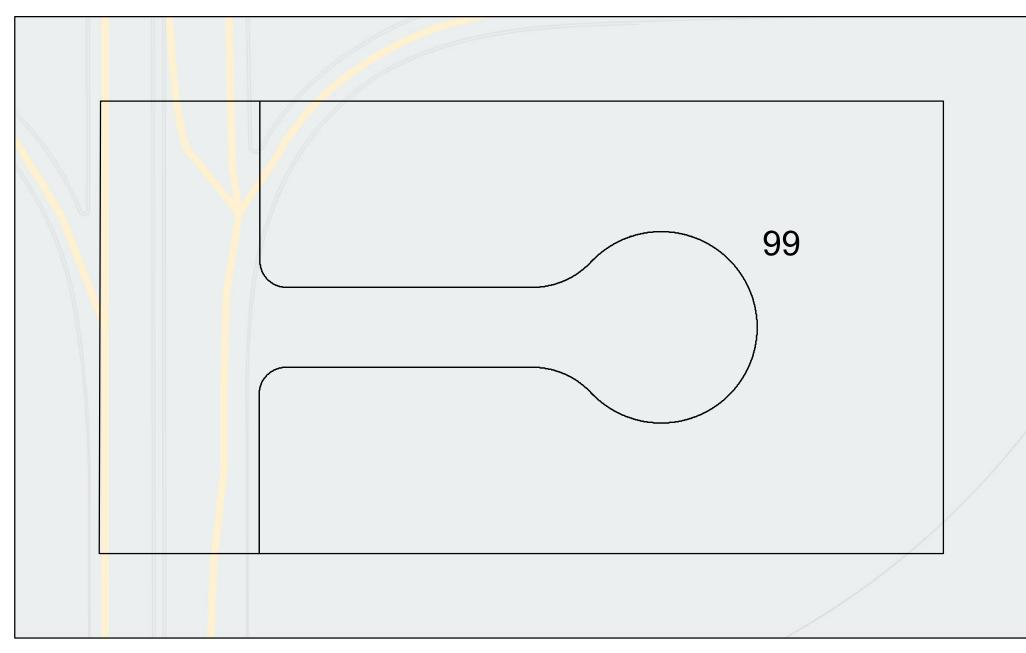


Lot Lines (Layer 24/17)

Failed

Lot/block line connectivity error detected on one or more lines. This must be corrected prior to final submission. Note: this may be due to the existence of divider lines, and if so this message can be ignored.



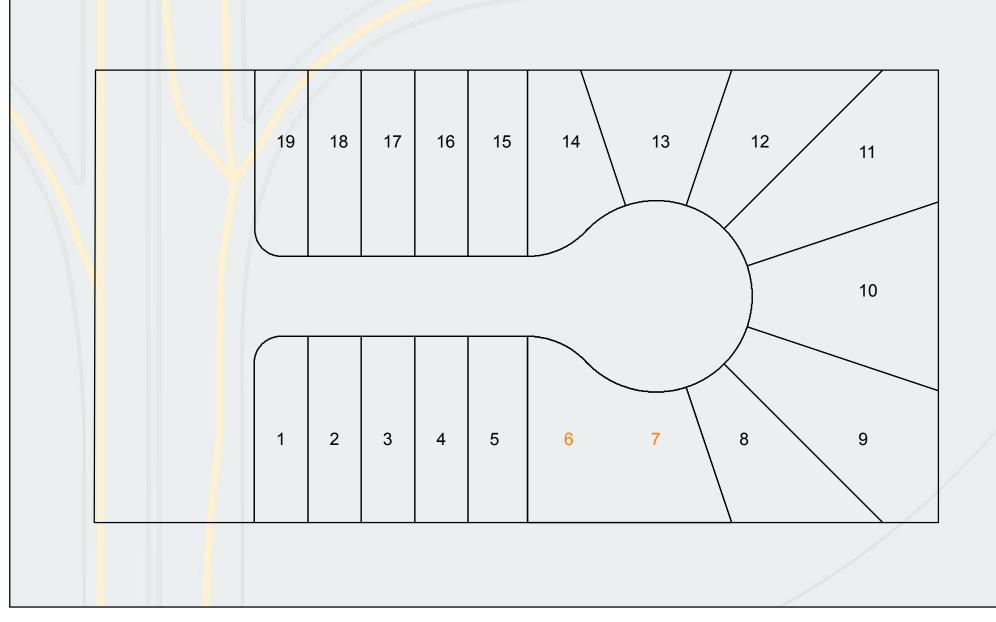


Block Numbers (Layer 20)

Passed

Every block has a block number.



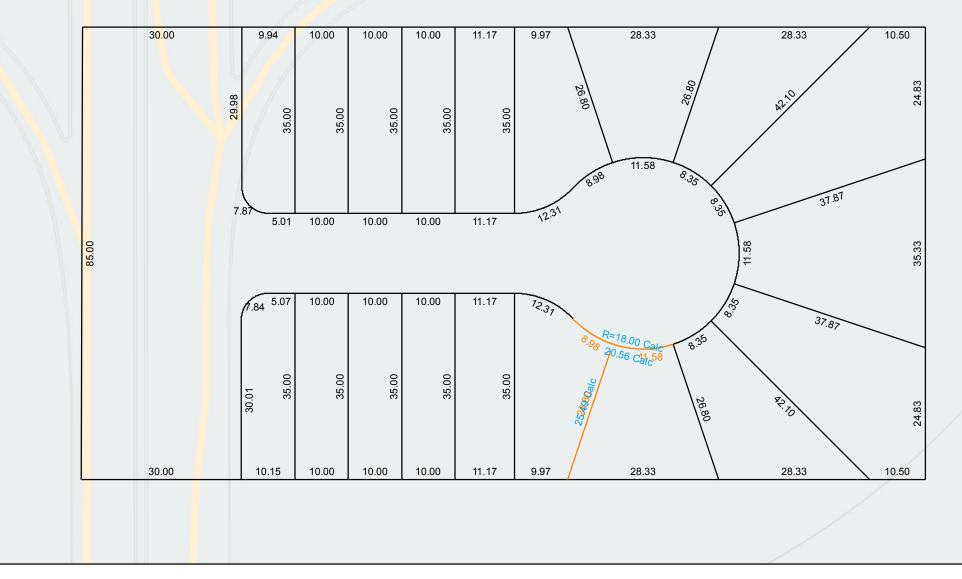


Lot Numbers (Layer 19)

Warning

Lot numbers are not available for one or more lots, or multiple lot numbers exist for one or more lots. Note that this may be the result of lot line connectivity errors - check if there are any errors in the Lot Lines Report first. This should be corrected prior to final submission.





Dimensions (Layer 22)

Warning

Line has incorrect or missing dimension. This may be due to linework issues - check for errors in the lot lines or block lines reports. This should be corrected prior to final submission.

