

CASPER
Calgary Automated Survey Plan Evaluation and Reporting Subdivision Plan

CASPER_sample_pass.dwg

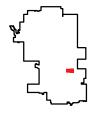
Summary

Verification Date: April 8, 2014 Verfication Completed: 12:22:16 PM

Number of Errors: Number of Warnings:

Community: SOUTH FOOTHILLS; SECTION 23

OVERALL STATUS: Passed



Location

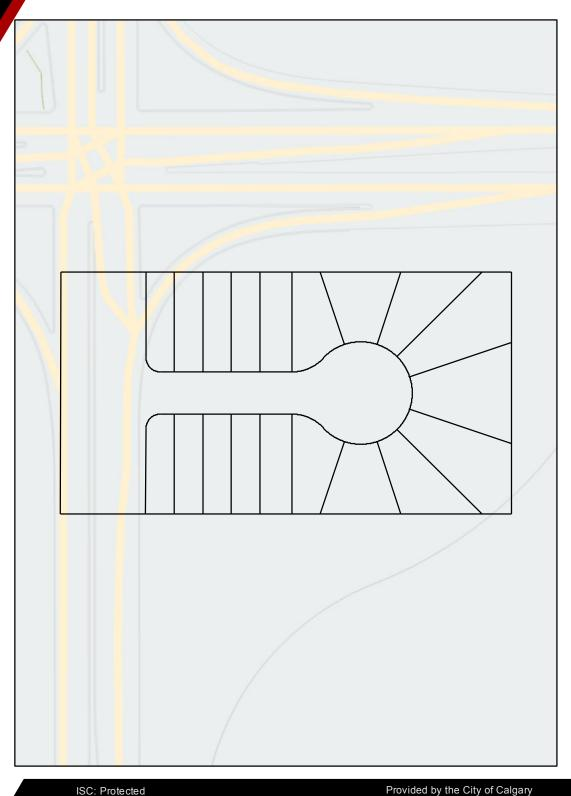
City	Result	ATS Section(s)	Message
Calgary	Passed	23-23-29-W4M	Plan has been successfully located within a valid City of Calgary ATS section. Please confirm plan location against City base map.

Layer

Туре	Result	Layer	Message
Mandatory Layers	Passed	8 17 22	All mandatory layers are available.
Optional Layers	Info		Optional layers 1,4,5,7,16,23,25 are missing. These should exist prior to final submission, if applicable to this plan.

Content

Туре	Result	Layer	Message
Plan Outline	Passed	8	Plan outline is complete.
Block Lines	Passed	17	Block lines are complete.
Lot Lines	Passed	24/17	Lot and block lines connectivity is fine.
Block Numbers	Passed	20	Every block has a block number.
Lot Numbers	Passed	19	Every lot has one lot number.
Dimensions	Passed	22	All lines have correct dimensions.



Provided by the City of Calgary

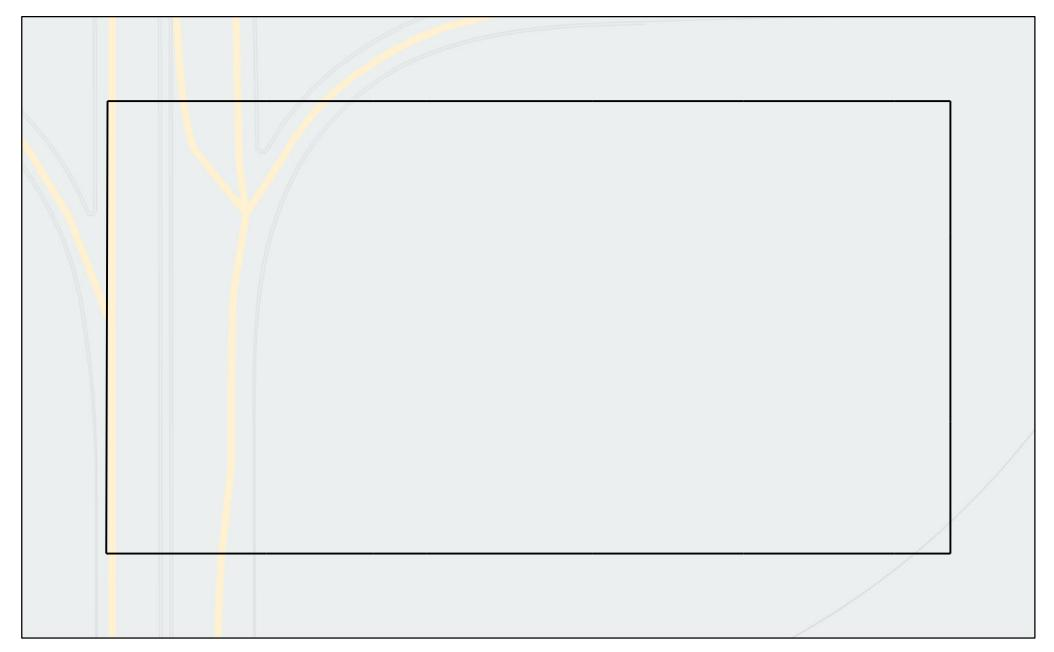


CASPERCalgary Automated Survey Plan Evaluation and Reporting

Affected Parcel Information

Address	Legal Description	Land Use Designation
5300.86 AV SE	0711700:1:1	LG.

ISC: Protected Provided by the City of Calgary



Plan CASPER_sample_pass.dwg Job 00000347

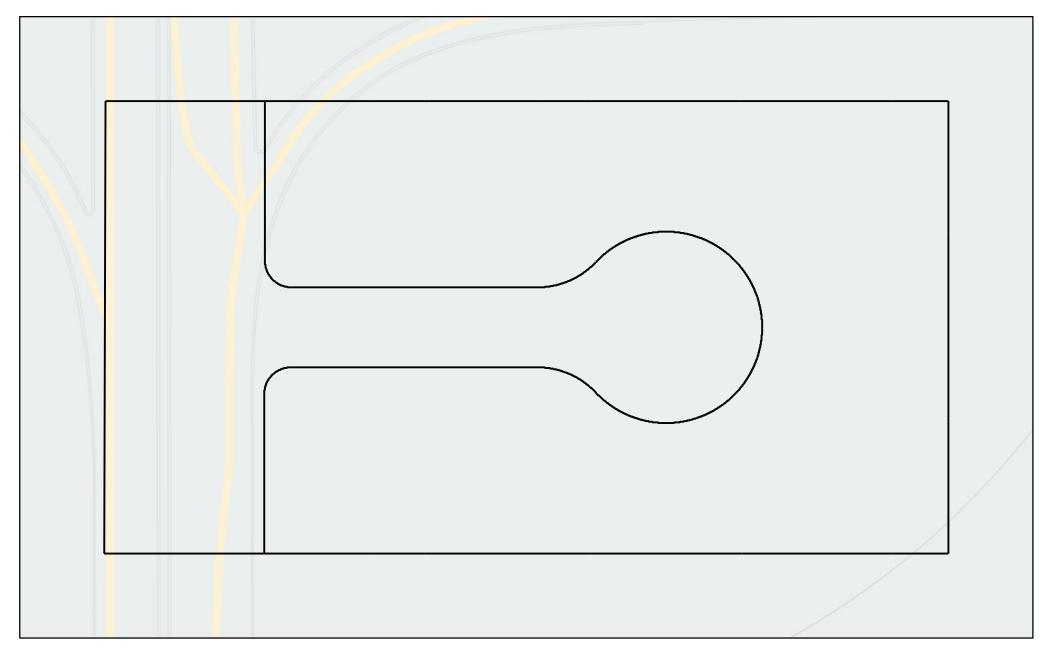
Plan Outline (Layer 8)

Passed

Plan outline is complete.



Provided by the City of Calgary



Plan CASPER_sample_pass.dwg Job 00000347

Block Lines (Layer 17)

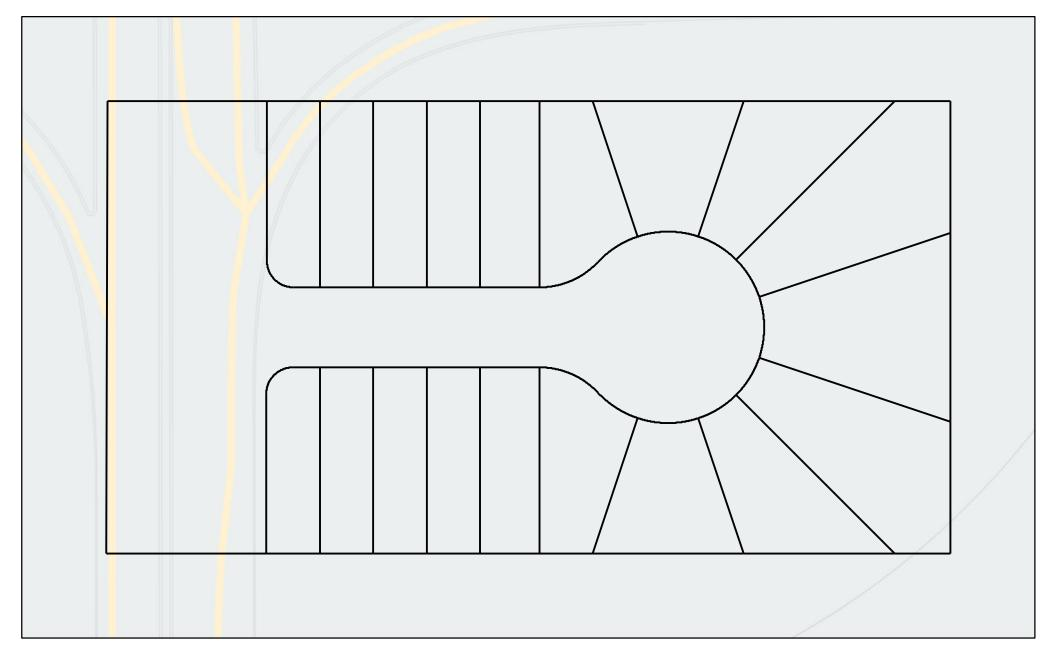
Passed

Block lines are complete.



CASPER
Calgary Automated Survey Plan Evaluation and Reporting
Block Lines





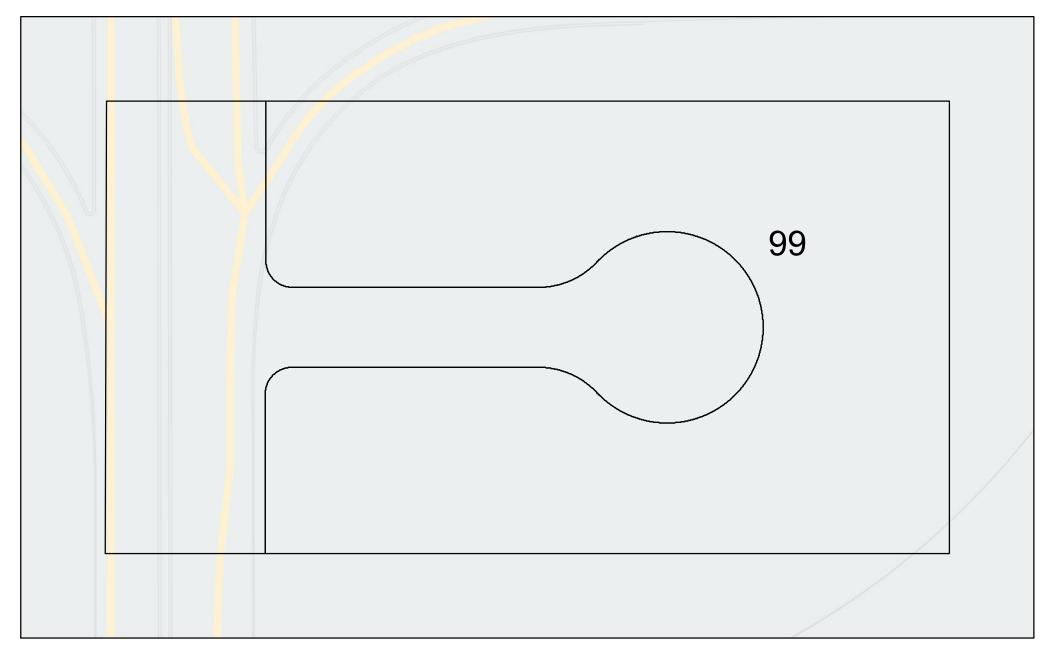
Plan CASPER_sample_pass.dwg Job 00000347

Lot Lines (Layer 24/17)

Passed

Lot and block lines connectivity is fine.





Plan CASPER_sample_pass.dwg Job 00000347

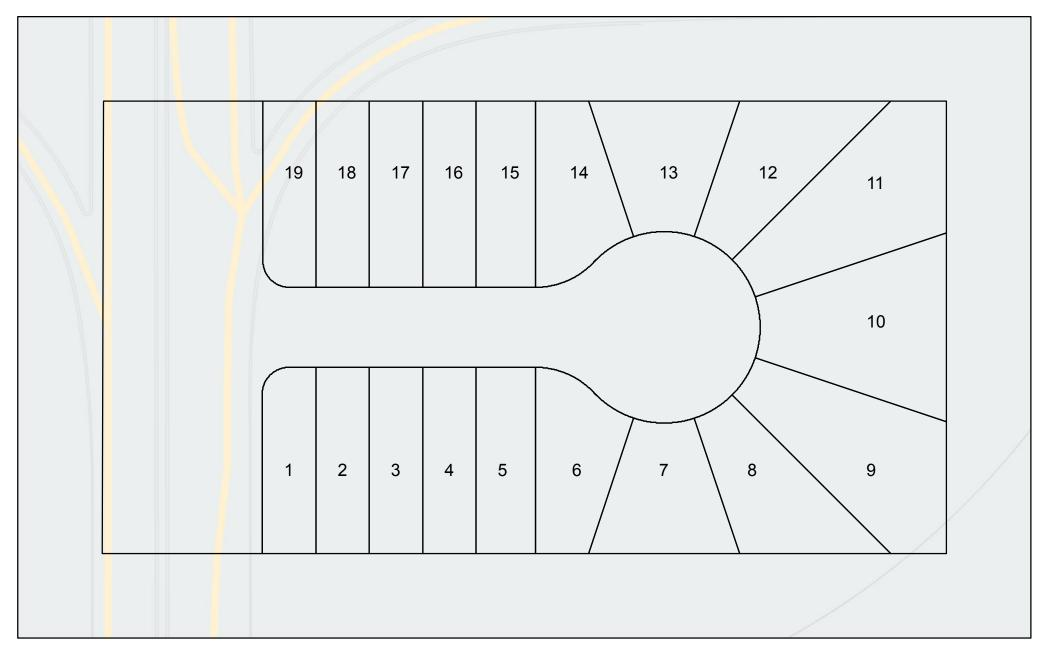
Block Numbers (Layer 20)

Passed

Every block has a block number.

CASPER





Plan CASPER_sample_pass.dwg Job 00000347

Lot Numbers (Layer 19)

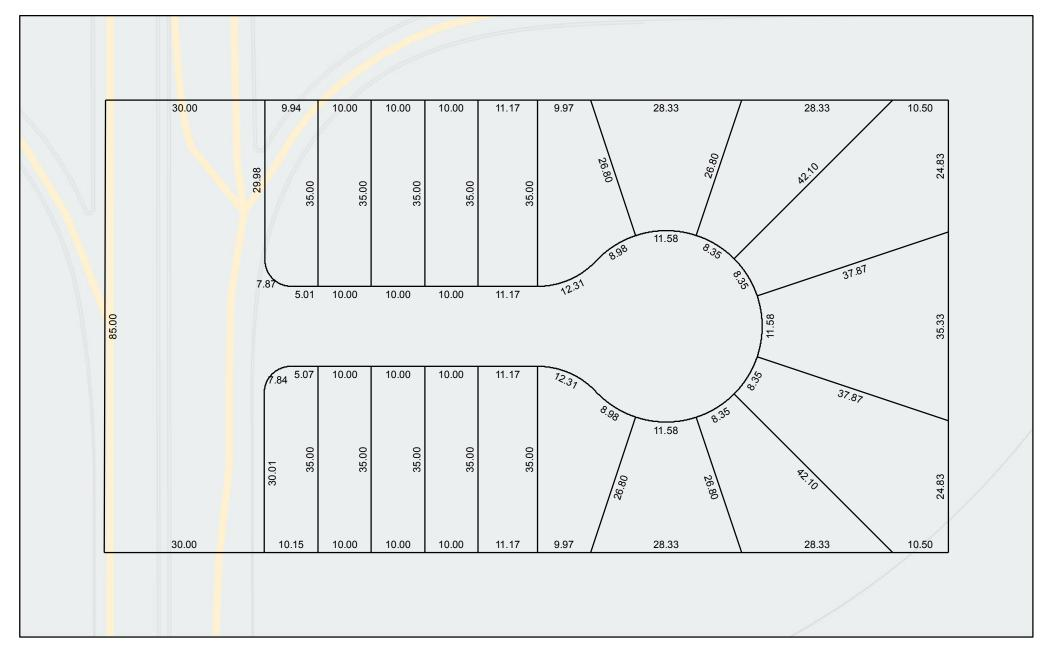
Passed

Every lot has one lot number.



CASPER
Calgary Automated Survey Plan Evaluation and Reporting
Lot Numbers





Plan CASPER_sample_pass.dwg Job 00000347

Dimensions (Layer 22)

Passed

All lines have correct dimensions.



