#### **BYLAW NO. 31Z2006**

#### BEING A BYLAW OF THE CITY OF CALGARY TO AMEND THE CITY OF CALGARY LAND USE BYLAW 2P80 (Land Use Amendment LOC2005-0128)

**WHEREAS** it is desirable to amend The City of Calgary Land Use Bylaw Number 2P80 to change the Land Use Designation of certain lands within the City of Calgary;

**AND WHEREAS** Council has held a public hearing as required by Section 692 of the *Municipal Government Act*, R.S.A. 2000, c.M-26 as amended;

NOW, THEREFORE, THE COUNCIL OF THE CITY OF CALGARY ENACTS AS FOLLOWS:

- 1. The City of Calgary Land Use Bylaw, being Bylaw 2P80 of the City of Calgary, is hereby amended by deleting that portion of the Land Use Map shown as shaded on Schedule "A" to this Bylaw and substituting therefor that portion of the Land Use Map shown as shaded on Schedule "B" to this Bylaw, including any Land Use Designation, or specific Land Uses and Development Guidelines contained in the said Schedule "B".
- 2. This Bylaw comes into force on the date it is passed.

READ A FIRST TIME THIS 24<sup>th</sup> DAY OF APRIL, 2006.

READ A SECOND TIME THIS 24<sup>th</sup> DAY OF APRIL, 2006.

READ A THIRD TIME THIS 24<sup>th</sup> DAY OF APRIL, 2006.

DEPUTY MAYOR

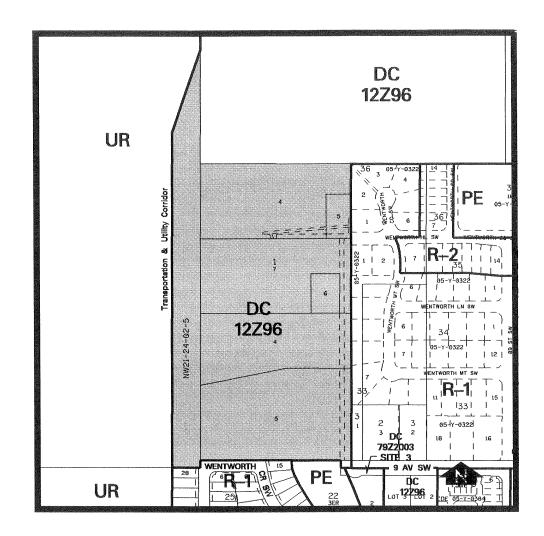
DATED THIS 24<sup>th</sup> DAY OF APRIL, 2006.

upford

ACTING CITY CLERK

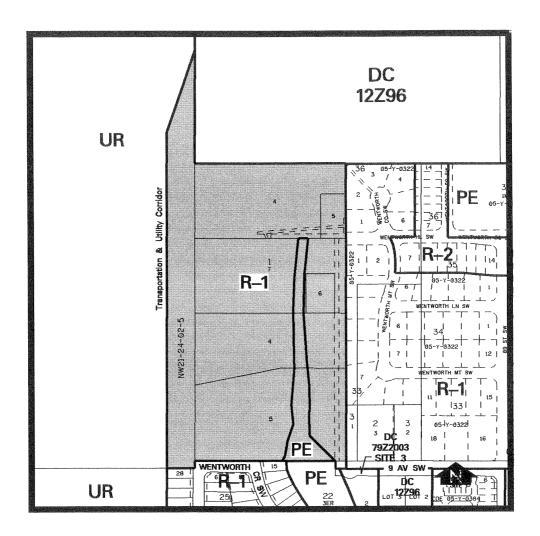
## Amendment LOC2005-0128 Bylaw 31Z2006

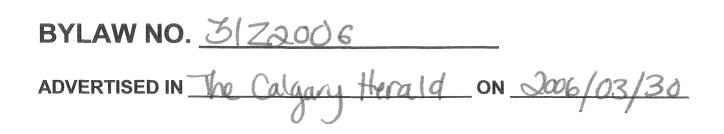
# SCHEDULE A



## Amendment LOC2005-0128 Bylaw 31Z2006

# **SCHEDULE B**







To redesignate the land located at 9220, 9240, 9258, 9270, 9280 & 9420 – 9 Avenue SW (Plan 0011956 Block 1, Lots 4 & 5; Plan 9511365 Block 1 Lots 4 & 5; Plan 0412079 Block 1 Lot 7, portion of the N1/2 Section 21-24-2-5) and 470-85 Street SW (Plan 0412079 Block 1 Lot 6) from DC Direct Control District to R-1 Residential Single-Detached District and PE Public Park, School & Recreation District.