BYLAW NO. 18D2008

BEING A BYLAW OF THE CITY OF CALGARY TO AMEND THE LAND USE BYLAW 1P2007 (LAND USE AMENDMENT LOC2008-0006)

WHEREAS it is desirable to amend the Land Use Bylaw Number 1P2007 to change the land use designation of certain lands within the City of Calgary;

AND WHEREAS Council has held a public hearing as required by Section 692 of the *Municipal Government Act*, R.S.A. 2000, c.M-26 as amended;

NOW, THEREFORE, THE COUNCIL OF THE CITY OF CALGARY ENACTS AS FOLLOWS:

- 1. The Land Use Bylaw, being Bylaw 1P2007 of the City of Calgary, is hereby amended by deleting that portion of the Land Use District Maps shown as shaded on Schedule "A" to this Bylaw and substituting therefor that portion of the Land Use District Maps shown as shaded on Schedule "B" to this Bylaw, including any land use designation, or specific land uses and development guidelines contained in the said Schedule "B".
- 2. This Bylaw comes into force on June 1, 2008.

READ A FIRST TIME THIS 14th DAY OF APRIL, 2008.

READ A SECOND TIME THIS 12th DAY OF MAY, 2008.

READ A THIRD TIME THIS 12th DAY OF MAY, 2008.

DEPUTY MAYOR

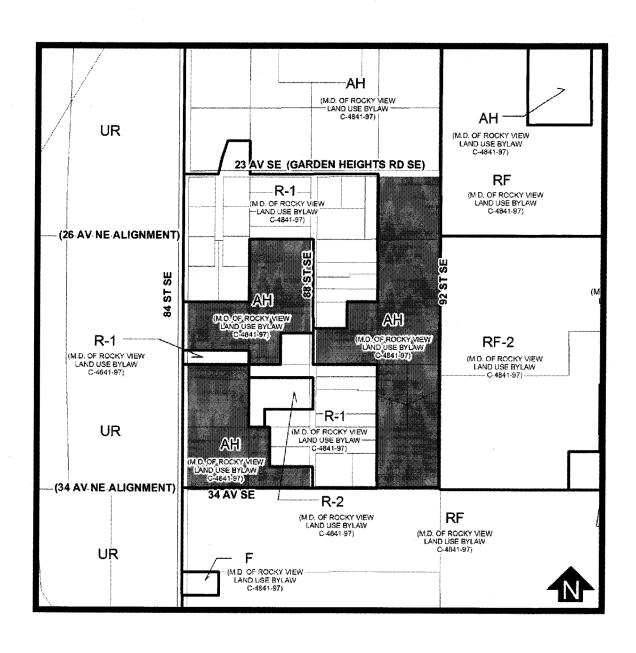
SIGNEDTHIS 12th DAY OF MAY, 2008.

ACTING CITY CLERK

SIGNEDTHIS 12th DAY OF MAY, 2008.

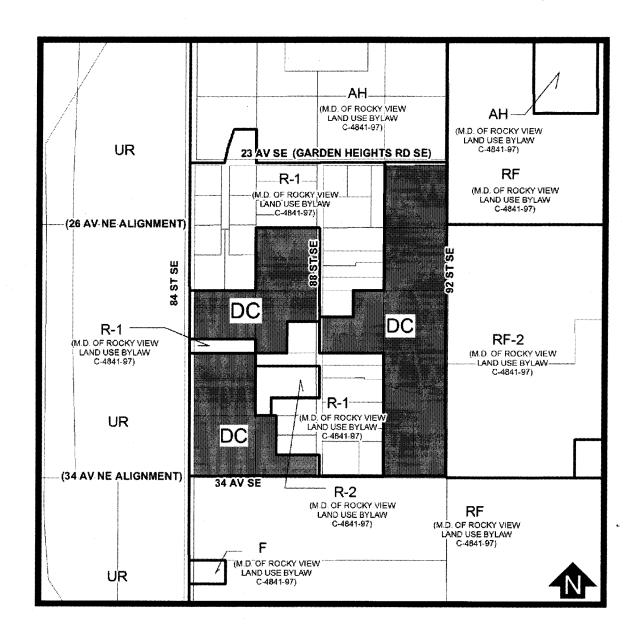
Amendment LOC2008-0006 Bylaw 18D2008

SCHEDULE A



Amendment LOC2008-0006 Bylaw 18D2008

SCHEDULE B



DC DIRECT CONTROL DISTRICT

Amendment LOC2008-0006 Bylaw 18D2008

SCHEDULE B

CONTINUED

Purpose Statement

- 1 This Direct Control District is intended to
 - (a) provide for a range of *parcel* sizes for Extensive Agricultural uses; and
 - (b) provide for traditional agricultural pursuits on large *parcels* of land while recognizing the emerging trends towards new agricultural *uses* which may be successfully developed on smaller *parcels* of land.

Compliance with Bylaw 1P2007

2 Unless otherwise specified, the rules and provisions of Parts 1, 2, 3 and 4 of Bylaw 1P2007 apply.

Reference to Bylaw 1P2007

A reference to a section of Bylaw 1P2007 within this Bylaw is deemed to be a reference to the section as amended from time to time.

Site 43.54 hectares± (107.61acres ±)

Permitted Uses

The **permitted uses** of the Special Purpose – Future Urban Development (S-FUD) district of Bylaw 1P2007 apply.

Discretionary Uses

The **discretionary uses** of the Special Purpose – Future Urban Development (S-FUD) district of Bylaw 1P2007 apply.

Bylaw 1P2007 District Rules

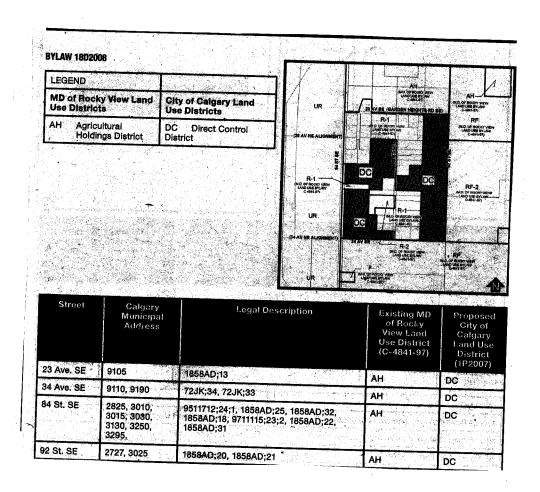
Unless otherwise specified, the rules of the Special Purpose – Future Urban Development (S-FUD) district of Bylaw 1P2007 apply.

Parcel Area

7 The minimum area of a *parcel* is 8.1 hectares (20.0 acres)

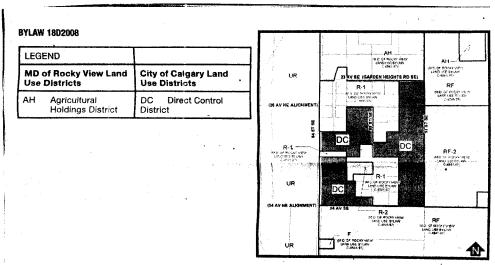
BYLAW NO. <u>18D2008</u>

ADVERTISED IN: Calgary Sun on Thursday March 20, 2008



BYLAW NO. 18D2008

ADVERTISED IN: Calgary Sun on Thursday March 27, 2008



Street	Calgary Municipal Address	Legal Description	Existing MD of Rocky View Land Use District (C-4841-97)	Proposed City of Calgary Land Use District (1P2007)
23 Ave. SE	9105	1858AD;13	AH.	DC
34 Ave. SE	9110, 9190	72JK;34, 72JK;33	AH	DC
84 St. SE	2825, 3010, 3015, 3030, 3130, 3250, 3295,	9511712;24;1, 1858AD;25, 1858AD;32, 1858AD;18, 9711115;23;2, 1858AD;22, 1858AD;31	AH	DC
92 St. SE	2727, 3025	1858AD;20, 1858AD;21	АН	DC

TO:	CITY CLERK		
FROM:	DEVELOPMENT AND BUILDING APPROVALS		
RE:	LUB/18D2008		
======	=======================================		
APPROVED A	S TO CONTENT	IAN COPE HEAD - ORIGINATING BUSINESS UNIT	
APPROVED A	S TO FORM	SHART SHIGEHIRO CITY SOLICITOR	
BUDGET PRO			
DATE OF COUNCIL INSTRUCTION (if applicable)			