BYLAW NUMBER 247D2018

BEING A BYLAW OF THE CITY OF CALGARY TO AMEND THE LAND USE BYLAW 1P2007 (LAND USE AMENDMENT LOC2018-0021/CPC2018-0840)

WHEREAS it is desirable to amend the Land Use Bylaw Number 1P2007 to change the land use designation of certain lands within the City of Calgary;

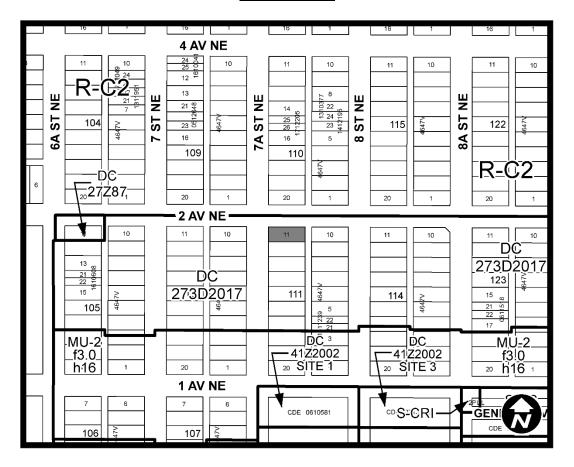
AND WHEREAS Council has held a public hearing as required by Section 692 of the *Municipal Government Act*, R.S.A. 2000, c.M-26 as amended;

NOW, THEREFORE, THE COUNCIL OF THE CITY OF CALGARY ENACTS AS FOLLOWS:

- 1. The Land Use Bylaw, being Bylaw 1P2007 of the City of Calgary, is hereby amended by deleting that portion of the Land Use District Map shown as shaded on Schedule "A" to this Bylaw and substituting therefor that portion of the Land Use District Map shown as shaded on Schedule "B" to this Bylaw, including any land use designation, or specific land uses and development guidelines contained in the said Schedule "B".
- 2. This Bylaw comes into force on the date it is passed.

	SEPTEMBER 19 4013	
READ A FIRST TIME THIS	SEPICE BER 10 COLD	
READ A SECOND TIME THIS _	Schot Hanningham a fine to	
READ A THIRD TIME THIS.	CALATER DEW 3 C TUTY	
	MAYOR	
	SIGNED ONSEPTEMBER 17 2011	
	Dubeth	
	ACTING CITY CLERK	
	SIGNED ONSEPTEMBER 1.5 11.1	

SCHEDULE A



4 AV NE 24 8 25 0 10 10 10 13 ST NE 8 븯 ST NE 빌 빌 21 % 8 22 € 24 ST ST ST 23 8 104 122 115 23 8 16 Υ. 109 110 R-C2 DC 27Z87 20 2 AV NE 10 11 10 DC 13 273D2017 21 9 22 F DC 123 273D2017 111 114 105 MU-2 ĎČ_³ DC MU-2. 41Z2002 41Z2002 _f3.0_ f3!0 h16 20 SITE 1 20 SITE 3 20 20 h 16 1 1 AV NE ©S≟CRI

SCHEDULE B

DC DIRECT CONTROL DISTRICT

Purpose

This Direct Control District is intended to provide for a multi- residential development as a *permitted use* where it conforms to the plans in Schedule "C".

Compliance with Bylaw 1P2007

106

2 Unless otherwise specified, the rules and provisions of Parts 1, 2, 3 and 4 of Bylaw 1P2007 apply to this Direct Control District.

Reference to Bylaw 1P2007

Within this Direct Control District, a reference to a section of Bylaw 1P2007 is deemed to be a reference to the section as amended from time to time.

Defined Uses

- 4 In this Direct Control District:
 - (a) "Permitted Development" means a use:

107

- (i) that consists of one *main residential building* containing four *units*;
- (ii) that has motor vehicle parking stalls; and
- (iii) that conforms with the plans attached to this Direct Control District as Schedule "C".

Permitted Uses

- 5 (1) The *permitted uses* of the Residential Grade-Oriented Infill (R-CG) District of Bylaw 1P2007 are the *permitted uses* in this Direct Control District.
 - (2) The following **uses** are **permitted uses** in this Direct Control District provided the **development** conforms with the plans attached as Schedule "C" of this Direct Control District:
 - (a) **Permitted Development**.

Discretionary Uses

The **discretionary uses** of the Residential – Grade-Oriented Infill (R-CG) District of Bylaw 1P2007 are the **discretionary uses** in this Direct Control District.

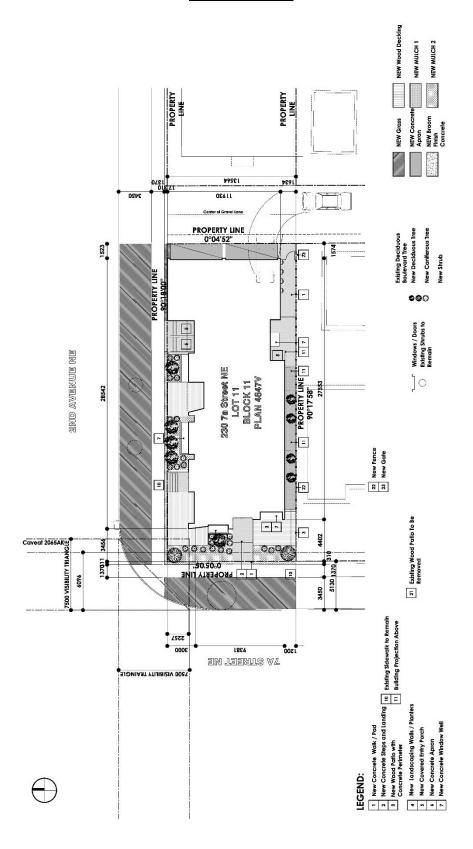
Bylaw 1P2007 District Rules

7 Unless otherwise specified, the rules of the Residential – Grade-Oriented Infill (R-CG) District of Bylaw 1P2007 apply in this Direct Control District.

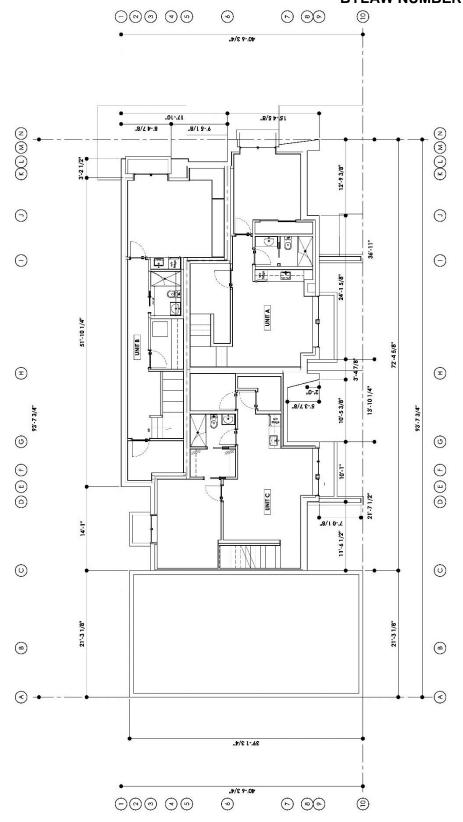
Development Plans for Permitted Development

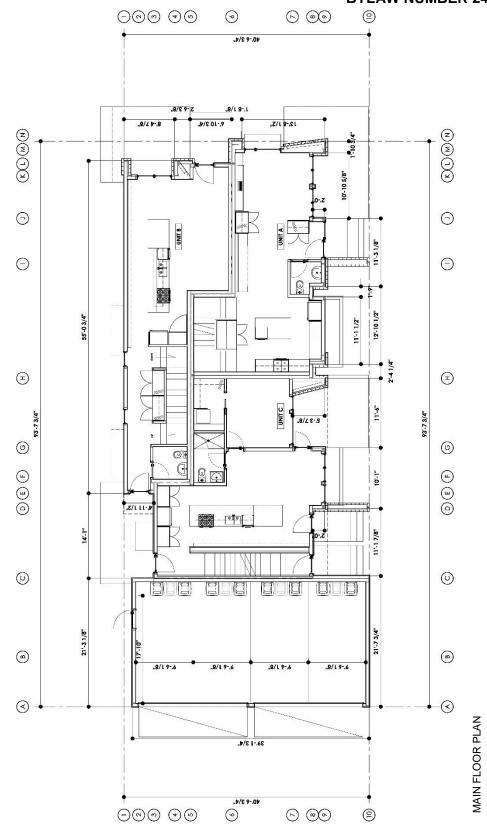
Comprehensive plans must be submitted to the **Development Authority** as part of a **development permit** application for **Permitted Development**. In considering such an application, the **Development Authority** must ensure the **development** plans conform with the plans attached to this Direct Control District as Schedule "C".

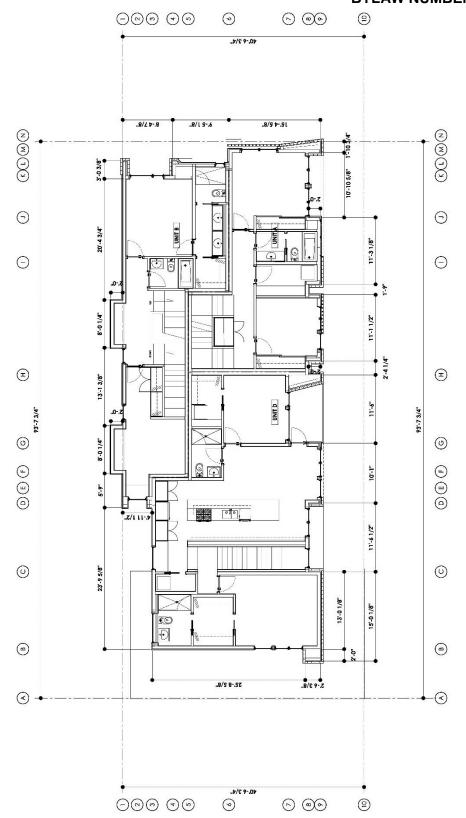
SCHEDULE C



BASEMENT FLOOR PLAN







SECOND FLOOR PLAN

