

Report Back // What We Heard, What We Did May 23, 2017

Project overview

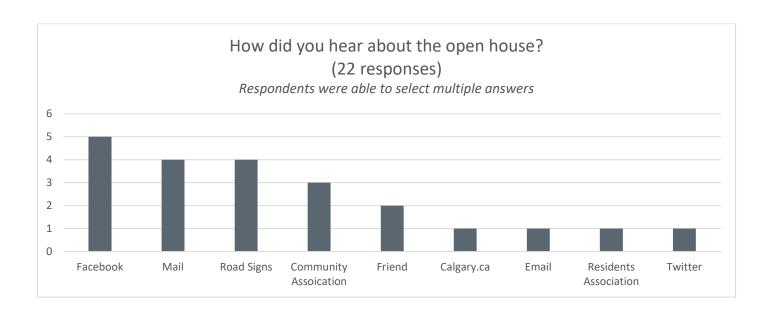
The City of Calgary is implementing a traffic calming project on Midlake Boulevard S.E., between Bannister Road S.E. and Sunbank Road S.E., to address a number of traffic concerns identified by the community including vehicle speeds and pedestrian safety. The proposed traffic calming measures will improve safety on Midlake Boulevard S.E. for people who walk, bike and drive.

The traffic calming project will also include the extension of bike lanes from Sunmills Drive S.E. along Midlake Boulevard S.E. to Bannister Road S.E.

Engagement overview

As a part of the engagement plan, The City presented the preliminary design concept at a public open house and on the project website to gather input to refine the plan.

This report reflects what we heard at the open house that was held at Midnapore School on Tuesday, May 23, 2017, from 6:30 to 8 p.m. Sixty-three people attended and 22 comment forms were collected.



What we asked

Participants were shown the preliminary design concept that included:

Mid-block curb extensions to protect parking areas



Report Back // What We Heard, What We Did May 23, 2017

- Removal of channelized right-turns to slow turning vehicles and reduce pedestrian crossing distances
- Extension of bike lanes from Sunbank Road S.E. to Midpark Boulevard S.E.
- Reconfiguration of the intersection at Midpark Rise S.E. to accommodate curb extensions and channel traffic to the appropriate lanes
- New pathway along the north side of the commercial area near Bannister Road S.E.

Participants were then asked to provide feedback regarding:

- Strengths and weaknesses of the preliminary concept
- Other concerns or opportunities along the corridor not addressed by the preliminary concept

Participants provided this feedback by:

- Filling out comment sheets
- Providing their thoughts on Post-it notes and placing them on a drawing of the preliminary plan

What we heard

Feedback and input collected from the comment forms and maps were transcribed into themes by geographic location along the corridor.

- For a detailed summary of the input that was provided, please see the Summary of Input section.
- For a detailed listing of all the input that was provided, please visit the <u>Verbatim Comments</u> section.

What we are working on

We are currently reviewing the input received at the open house and online, and are refining the plan to make further improvements.

Next steps

The final design will be shared with the public online in Fall 2017.



Report Back // What We Heard, What We Did May 23, 2017

Summary of input

Below is a summary of what we heard about the preliminary design concept at the public open house.

Summary of feedback collected from comment forms and map activity

Zone 1: Midlake Boulevard west of and including Midpark Boulevard / Midridge Drive intersection

Strengths	Weaknesses
(No responses)	 Increased volume/queues
	 Unnecessary cost
	 Removal of right turn
	Ineffective
	Bike lanes not needed
	Education needed only
	 Leads to shortcutting
	 Protected parking not needed
	 Concern for cyclist safety
	Bike lane connectivity needed
	Project timing
	Reduced Traffic flow
Opportunities	Concerns
Reduce speed limit	 Increased volume/queues
Bus lay-by	 Shortcutting
 Improve signal timing 	Poor lighting
 Advanced left turn needed 	 Pedestrian safety
 Additional signage needed 	 Separate pathway users
Expand the plan	

Zone 2: Midlake Boulevard from Midpark Boulevard / Midridge Drive to and including Midridge Drive

Strengths	Weaknesses
 Addresses protected parking needs 	Reduced to one lane
 Pedestrian safety 	 Leads to shortcutting
	 Increased volume/queues
	 Protected parking not needed
	 Speed/speeding
	Traffic enforcement not needed
	Curb extension locations



Report Back // What We Heard, What We Did May 23, 2017

Zone 2 continued

Opportunities	Concerns
 Additional signage needed 	 Impact to traffic flow
 Extend playground zones 	 Speed/speeding
 Address speed/speeding 	 Shortcutting
 Improve playground/school zone safety 	 Accessibility
 Temporary measures needed 	 Pedestrian safety
 Traffic lights needed 	
 Speed bumps needed 	
Expand the plan	
 Traffic enforcement needed 	

Zone 3: Midlake Boulevard south of Midridge Drive to Sun Valley Boulevard

Strengths	Weaknesses	
Narrow roadway	Bike lanes not needed	
 Protected parking needed 	Extend bike path	
Bike lanes needed	 Concern for cyclist safety 	
Slows traffic	Education needed	
Opportunities	Concerns	
 Address pedestrian safety 	 Cyclist speed 	
 Improve existing crosswalks 	Cyclist safety	
 Improve accessibility at crosswalks 		
 Additional signage needed 		
Reduce speed limit		
 Protected parking needed 		
 Address bike lane operation 		
 Address cyclist safety 		
 Address speed/speeding 		
 Improve playground/school zone safety 		
 Improve signal timing 		
 Additional lake entrance needed 		
 Aesthetics 		
Wider median spacing		



Report Back // What We Heard, What We Did May 23, 2017

Zone 4: Intersection of Midlake Boulevard / Sunmills Drive and Sun Valley Boulevard

Strengths	Weaknesses
 Separation of road users 	 Leads to shortcutting
	 Unnecessary cost
	 Sidewalk improvements not included
	 Ineffective
	 Increased traffic/queues
Opportunities	Concerns
 Toll road 	Signal timing
	 Increased traffic queues
	 Shortcutting
	 Signal lights needed
	 Speed/speeding
	 Intersection visibility
	 Cyclist safety
	 Pedestrian safety

Comments located outside the study area

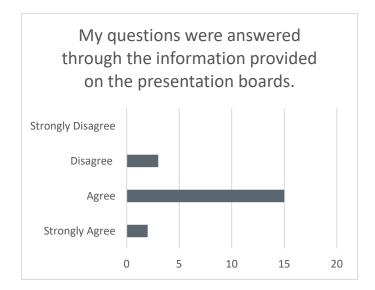
Strengths	Weaknesses
(No responses)	(No responses)
Opportunities	Concerns
 Additional signage needed 	Leaky watermain
 Dedicated turning lanes needed 	 Problems with parking
	 Speed/speeding
	Pedestrian safety
	Reduced LRT parking
	Signal lights needed

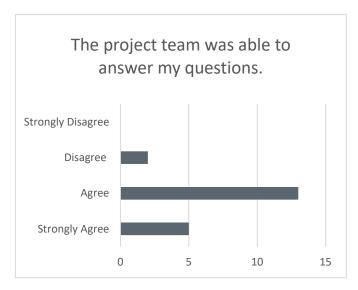


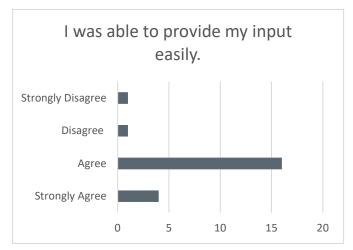
Report Back // What We Heard, What We Did May 23, 2017

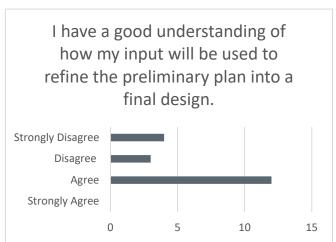
Open house evaluation

Attendees were asked to circle their level of agreement with the following statements:



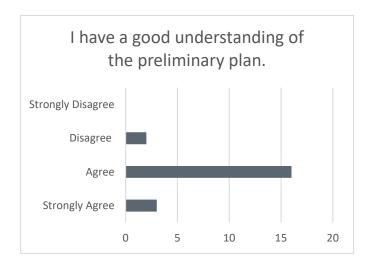








Report Back // What We Heard, What We Did May 23, 2017





Report Back // What We Heard, What We Did May 23, 2017

Verbatim Comments

Comment Forms – Preliminary Plan Evaluation

Do you have any additional comments you would like to add regarding the preliminary plans?

Preliminary proposal looks good! My family is also interested in a traffic calming measure for the key hole on the road in front of Midnapore School.

Yes the speed limit outside the playground zone should be 40 km/hour all the way in this project and the items that are proposed I think are good.

I would very much like to see the traffic calming measures extended into Midrise Key (between Midnapore School and Midsun Community Association).

It seems pointless to have the open house as it appears the changes will be made regardless. NO BIKE PATH. None of the attending city employees live in this community (I asked) so they truly have no understanding.

No. I think you are moving along at a reasonable rate. Keep up the good work.

I have big concerns with the increase in density of traffic on Midpark Blvd SE with change to McLeod and now community traffic changes. I have lived on this blvd for >15 years and with each change the traffic increases become congested, a speedway, loud. Are there proposed changes to this Midpark Blvd?

All I can say is that living on Midlake Blvd has become very stressful. I just want our community to be safe. Free from speeding drivers and careless driving of drivers and motorcycles.

Great idea. Love the concept. Pedestrian and bike safety.

The bike lane will NOT be an asset on Midlake Blvd. - still speeders and traffic calming may help! Too bad council has this plan decided.

Please extend calming measures to include Midrise.

I would like to suggest increased visibility for the pedestrian crosswalk on 6th and Midlake Blvd. as it is the only crosswalk for residents of Midnapore to walk and access the lake. I worry about pedestrian safety as I have witnessed many close calls. Reducing speed on Midlake Blvd. is necessary and I'm so happy to see measures being taken to calm the traffic. Thank you!

The traffic lights at Sun Valley Blvd. & Midlake Dr. are the longest lights in the world! Preliminary plans should take light synchronization into account too.

Thank you for sharing the plan and for giving residents the opportunity to contribute and respond. I thought traffic lights should be helpful but Peter explained the issues with that notion very well.

A person who has worked in industry for most of my life, we have spent millions educating workers of the dangers of vehicle traffic and do our best to keep them separate, yet here you seem to encourage additional cyclist/pedestrian interaction with vehicles even though we have an existing cyclist/pedestrian pathway 2 blocks from Midlake Blvd.

The mayor and city council have already mad the plan, voted on the plan and will proceed with the plan despite what the community suggests. BIKE LANES ARE DUMB.

In part with reducing the speed or extending the playground zones. People are and will use Midridge Dr. more and already speeding through the playground zone. Please have police review and patrol the playground area so they can see how it currently is operating and that the project will increase traffic even more.

Bike lanes are Nenshi's personal agenda and a waste of money in suburban areas.



Report Back // What We Heard, What We Did May 23, 2017

Keep our taxes low, try to use 40 km first! Wait and see what issue around completion of 162nd Ave and THEN assess.

Please consider future needs for Mid Sun - eg) will these changes accommodate people in wheelchairs? Sun Valley Blvd. continues to have a ton of fast traffic!

I plan to review again on web site.

If there were a lot of accidents I could understand why? But there isn't.

Comment Forms – Open House Evaluation

Do you have any comments about the open house?

Great job! Keep up the good work!

No formal presentation and question answer period to allow additional ideas like 40km speed limit outside playground zone.

The staff were very patient.

Thank you doing a very nice of job. Your friendliness and willing to answer questions is very welcomed.

Well done.

Friendly, knowledgeable people. Big maps not very clear - as in unable to determine exactly where some of this starts.

The map was helpful and city workers knew the situation and answered questions. There were a few loud mouths that made it difficult to have a conversation but I don't think they worked for the city.

It would be helpful to have a spoken presentation every 1/2 hour or so.

Thank you.

Appreciate the fact it was conducted

You should have had a city employee that lives in Midnapore to be at the open house.

Good layout, staff easy to talk to

You always send people who don't live in the area to explain stuff.

I feel the decision is already made and the staff were here to placate us. Please keep our taxes low by implementing a 40 km zone but NO bike lanes - the biggest waste of taxe payers \$ I have ever seen!

The BOLD NEO signage was well-timed, and well-located but the message wasn't clear as to what the "event" was about! Too vague, sounded like it was an info session regarding Midnapore School.

Very well organized

Is there any information you still require? How can we get this information to you?

I have signed up for the email alerts

Please wait and find out impact of 162 Ave to completion. THEN - start the research.



Report Back // What We Heard, What We Did May 23, 2017

Map Activity

Attendees were asked to place Post-it notes identifying strengths and weaknesses of the preliminary design concept.

Location	Comment	
Zone 1: West of and	Strengths	
including intersection at Midpark Blvd./Midridge Dr.	(No responses)	
	Weaknesses	
	 Issue with Midpark Blvd - increased traffic, becomes bypass traffic will come to a complete stop W/B in rush hour Creates further traffic congestion bikes & cars can co-exist educate users to limit issues Painted lines won't protect people No WBT 1 lane (there will be queues). Closing WBT W of Midridge will cause a traffic backup Unless bike lanes go somewhere they don't do much too early to make these decisions. wait until 162 AV is done so we can assess volume NBL double - people are already doing that waste of money 	
	it costs too much! keep taxes lower! Opportunities	
	 Bumpout for bus on Midlake W. of Midpark Bv. (backs up traffic) WB + EB -try 40 km instead of spending unnecessary city funds *Ppl see the 60kph sign but not the 50kph sign E of Midpark - make it all 50kph 40 km/h speed limit At Midpark BV SE check signal timing - NBL just stays on - can it only turn on when needed Need left turn light @ Midridge & Midlake No U-turn sign @ 3 way stop @ Midridge Drive Traffic calming on Midridge BV north of Midlake BV 	
	Concerns	
	 Will the be any proposed changes to Midpark Bvld from Midlake Blvd to Sun Valley Blvd? When the traffic changes the Bvld traffic is exponentially changing each time. It does not include turning across traffic (2 lanes) to get onto Midpark then race to lights out of Midpark gardens Look at impacts on Midpark So poorly lit in this block so in winter it is very hard to see pedestrians Keep bikes & pedestrians separate 	



Report Back // What We Heard, What We Did May 23, 2017

Zone 2: Midpark Blvd./Midridge Dr. to and including Midridge Dr.

Strengths

- Clearly defined bus parking vs parent/vehicle parking
- Pedestrians are safer
 Parking is more clearly defined

Weaknesses

- Keep 2 lanes on Midlake Blvd from Midridge Rd to Midridge Drive (towards McLeod Tr)
 If only one lane and it backs up people will cut through to community streets rather than wait in traffic
- This block no one parks. Should maintain two lanes. Closing will cause community cut through.
- Concerns with WBT down to one lane need two lanes
 Potential shortcutting down Midridge Dr SE and further upstream if queuing
- Keep Midlake Blvd 2 lanes. Enforce existing traffic laws.
- Midridge to Midpark keep 2 lanes
- One lane will cause traffic backups.
- I don't think it will actually slow people down, think that there will slow people
- No one parks here no parking lane needed.
- Curb extensions ppl coming off of Sun Valley Bv would turn down Midvalley Dr (may get issues there)
- Space apart more
- Concern with Midridge Dr speeding think more shortcutting with narrowing connect to 144 via Bannister

Opportunities

- More school zone signs
- Extend playground zone to edge of field
- Extend school zones
- Midnapore School could use improvement for parent drop off. Something needs to be changed.
- Need a merge lane to get out of Midridge Dr onto westbound Midlake Blvd
- ISLOWS sign for speeding
- Traffic lights here would help slow traffic and provide extra safety for school children
- Speed bumps along here would deter drag racing
- I would like traffic calming measures to include Midrise
- Photoradar 6 day week or permanent post for radar
- Temporary speed bumps until project done in school zone

Concerns

- Excellent to know there is a plan! One major issue is drag racing along Midpark Blvd and make entrance intersection problems in near collisions
- · Concerns with shortcutting
- Please make our sidewalks ACCESSIBLE (curb cuts etc) for folks in wheelchairs



Report Back // What We Heard, What We Did May 23, 2017

Zone 3: South of Midridge	Strengths	
Dr. to Sun Valley Blvd.	 Keeping parking To narrow thoroughfare like 1 lane in each direction Like 1 lane & bike lane Slows down traffic. Safely 	
	Weaknesses	
	 Biking lanes not needed. Many bike paths through community. Extend Sunmills bike path to meet existing path in Midnapore. Bike lanes not needed Concern with dooring with bike lanes We should educate drivers and cyclists & peds instead 	
	Opportunities	
	 Also would like a RFB or enhanced ped. Crossing Marked crosswalk What they said, a better pedestrian crossing is needed Improve visibility Mailbox loading zone needed Yield signs for bikers Ramp leads to bike lane - can we add a CT before ramp to slow cars? MORE RFBs Ramp on other side of sidewalk 40 km between Sun Valley Blvd & Midridge Dr Change school zone to playground zone Change length of light to cross Midlake Blvd to Sunmills Dr. NOT LONG ENOUGH. Better lighting at intersection (safety) Another entrance to the lake right here would be nice but not required if it creates undue problems for the management at the lake Maintain green space, make visually appealing (6 St. & Midlake Blvd.) Widen - a little intimidating opp. to stop if oncoming WB traffic The speed limit should be 40km outside playground 	
	Concerns	
	Concerns with how fast cyclists are coming onto road	
Zone 4: Midlake	Strengths	
Blvd./Sunmills Dr. and Sun Valley Blvd	This is a good way to separate all modes of traffic	
Near 14A Street S.W.	Weaknesses	
	Shortcutting from Stoney	

Not worth the money. Fix sidewalks.

Traffic congestion at intersections during rush hours

Bike lanes are not any safer.



Report Back // What We Heard, What We Did May 23, 2017

	Opportunities
	Make this a toll road 1\$/car 2\$/truck (residents get a free pass)
	Concerns
	 E-W signal timing too long on Sun Valley Blvd (timed @ 3.5 min) - causes U-turn, NB/SB queuing, left turn lights Signal timings Expect volumes if on Stoney - instead of taking Sun Valley Bv, they have been coming down S. Valley Bv - No come down Midpark Bv. We have to get these ppl to turn left instead of going straight on Midpark Bv. (always backed up) Maybe an additional light on Sun Valley Concern with speeding on Sun Valley Blvd - 80 km/hr? EBL - hard to see WBT @ Sun Valley Blvd Lots of ped/bikes
Comments located outside study area	Strengths
	(No responses)
	Weaknesses
	(No responses)
	Opportunities
	Put the yield sign back up @ Bannister to McLeod
	At next int. to west can this be dual WBL to Superstore?
	Concerns
	 @ Bannister RD concerns with NBT flying across - concerns with SBL and ped crossing EAST crosswalk (Empty field) LRT parking lot SOLD now no parking area for Shawnessy Centennial School parking on Midpark Close Double parking by nursing homes There is a water main leak somewhere (turned down pressure in area) We have a water main that is leaking. Let's fix that first. Water pressure is terrible. Fix leaky water main first! Sun Valley Dr unsignalized - hard to get out