



# Off-site Levy Bylaw Review

**Transportation Session #3** 

October 13, 2022



## Today's Agenda

- 1. Welcome & Agenda Overview
- 2. Meeting Norms (Hybrid)
- 3. Work Plan Update
- 4. Clarifications
- 5. Assumptions on Partial Project Costs
- 6. Bus Rapid Transit (BRT)
- 7. Discussion



### **Meeting Norms (hybrid)**

- Presentations: Hold questions until the end.
- Tone: Keep a positive tone. Discuss ideas on addressing issues.
- Listen & Respect: Every voice is an important voice. Everyone participants, no one dominates
- Sounds: Mute your mic when you are not talking (online).
   Speak-up so that those online can hear (in-person).
- **Sights:** You are encouraged to turn on your camera if you are online, and to face the camera when you are in person.
- Discussion: If you would like to comment or have a question, please raise your hand (in-person/online). We will get to you in order as best as we can.



## **Adjusted Work Plan**

Transportation	Topics
Session 1 – Thursday, March 17	Land (denominator)
Session 2 – Thursday, September 15	Recap Projects and costs  Interchanges  Structures over creek/rail Road widenings
Thursday, September 29	Cancelled
Session 3 – Thursday, October 13	Projects and costs  Session 2 continued  Bus Rapid Transit
Session 4 – Thursday, October 27 Session 5 – Thursday, November 10	Benefit methodology
Session 6 – Thurs (2), Movember 24	<ul><li>Transit buses</li><li>Traffic signals</li><li>5A</li></ul>
Session & Thursday, December 8 Session 8 – Thursday, December 15	Levy mechanics Transition from current levy Rate and wrap-up

NOTE: Dates subject to change



### For Information Only

#### **POLICIES AND PLANS:**

- 1. Calgary Transportation Plan: <a href="https://www.calgary.ca/transportation-plan.html">https://www.calgary.ca/transportation-plan.html</a>
- 2. RouteAhead: <a href="https://www.calgarytransit.com/content/transit/en/home/plans---projects/long-term-strategic-plans.html">https://www.calgarytransit.com/content/transit/en/home/plans---projects/long-term-strategic-plans.html</a>
- 3. Pathway and Bikeway Plan: <a href="https://www.calgary.ca/transportation-plan/pathway-bikeway-plan.html">https://www.calgary.ca/transportation-plan/pathway-bikeway-plan.html</a>
- 4. Goods Movement Strategy: <a href="https://www.calgary.ca/transportation-plan/goods-movement-strategy.html">https://www.calgary.ca/transportation-plan/goods-movement-strategy.html</a>



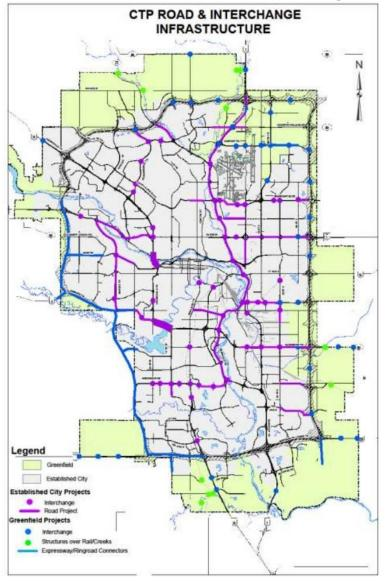
### **OSL Bylaw Review: Clarifications**

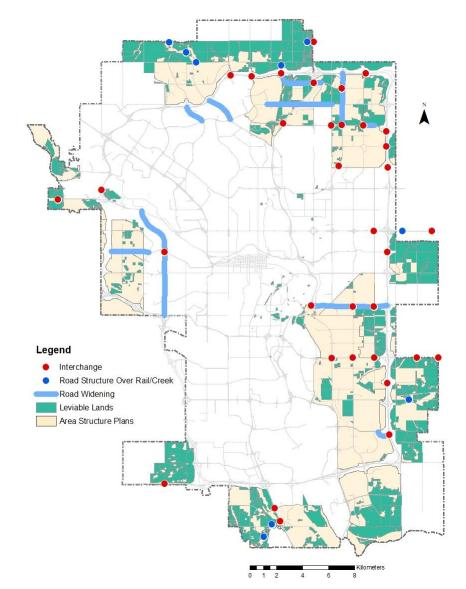
- PROVIDING SERVICES: Infrastructure needed to provide Council-approved services (Sidewalks & Pathways, Public Transit, Streets)
- **2. PROJECT COSTS:** currently in 2020 dollars, to be adjusted to 2022 dollars
- 3. HORIZON: Why 30 years was discussed
- **4. BENEFIT:** Not 100% (except possibly transit buses and traffic signals)
- 5. PROXIMITY: Projects selected based on proximity/connection

ISC: Unrestricted



## **OSL Bylaw Review: Clarifications**



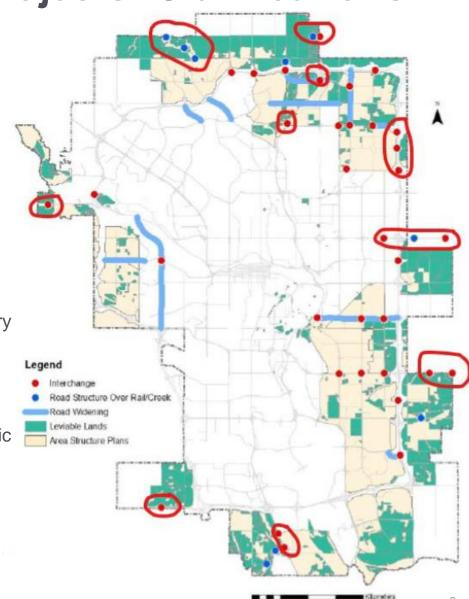




### **Boundary Projects: Clarifications**

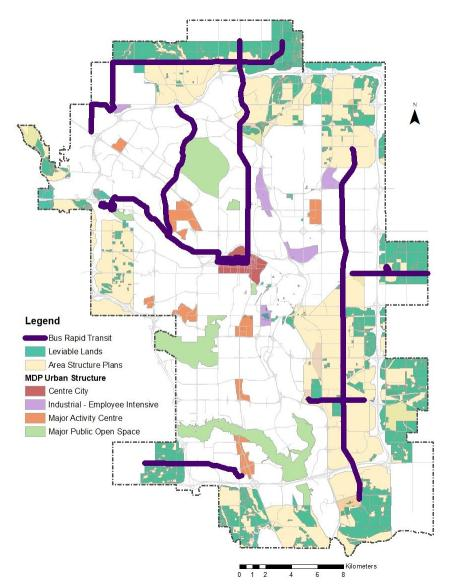
### Why projects were not partially costed:

- · 22X / 53 Street SW: partially costed
- TCH / 133 Street: half interchange connecting east
- Glacier Ridge: three creek crossings support Calgary traffic
  - Two fully in Calgary
  - Will revisit 160 Av at West Nose Creek
- 160 Av N / QEII: complete connections to the west
- Airport / Stoney IC: partially costed
- Stoney at 64 Av NE and 80 Av NE: connecting Calgary lands across Stoney Trail
- Trans-Canada Highway / 16 Av NE:
  - · 16 Av / 68 St NE fully in Calgary
  - TCH westbound third lane over rail supports traffic to/from Belvedere
  - TCH / 116 St E: partially costed
- Glenmore Trail East: 3 projects partially costed (includes a road widening east of Stoney Trail)
- Macleod Trail South: fully in Calgary





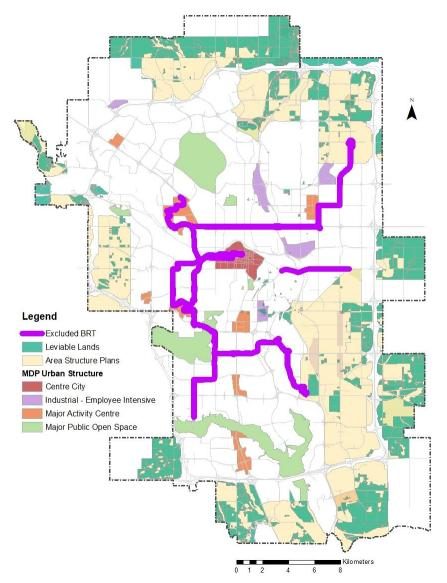
### **Bus Rapid Transit (BRT)**



- 1. Aligned to long term plans and strategies
- 2. Located in or near:
- New and actively developing communities
- Leviable industrial and employment lands
- Remaining lands with GMO
- 3. Connecting growing communities with:
- Major activity centres
- Employee intensive zones
- Primary transit network
- Major public open spaces
- 4. Anticipated need
- Within ~30-year horizon
- 5. Necessary to service new and actively developing communities



## **BRT Projects Removed from Bylaw**

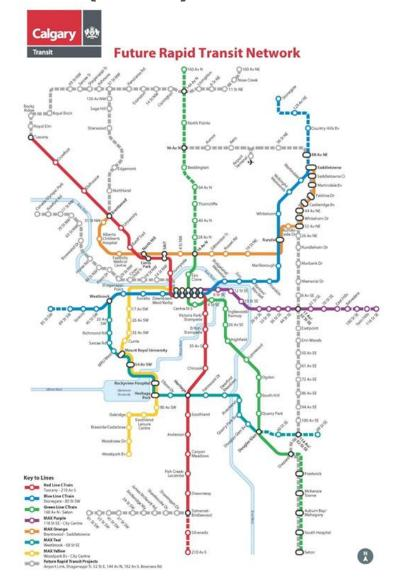


- 1. Aligned to long term plans and strategies
- 2. Completed



### **Bus Rapid Transit (BRT)**







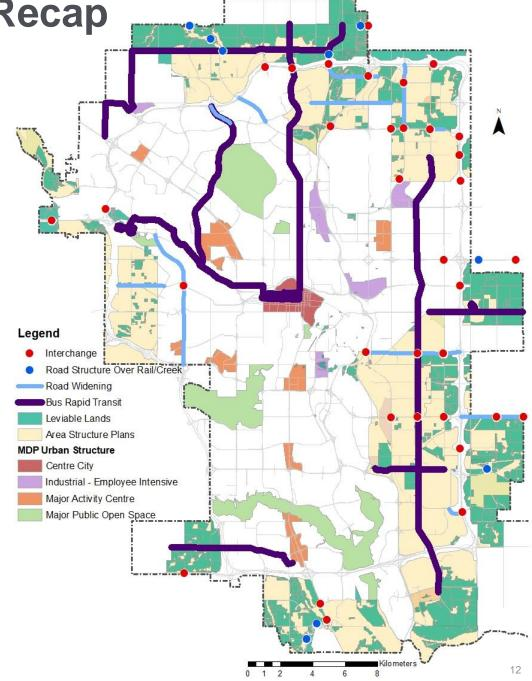
## **Project Recap**

### Covered so far:

- Interchanges
- Structures over Rail/Creek
- Bus Rapid Transit

#### Still to come:

- Greenfield Traffic Signals
- 5A Network
- Transit Buses





# **Next Steps**

Transportation	Topics
Session 1 – Thursday, March 17	Land (denominator)
Session 2 – Thursday, September 15	Recap Projects and costs  Interchanges  Structures over creek/rail Road widenings
Thursday, September 29	Cancelled
Session 3 – Thursday, October 13	Projects and costs <ul><li>Session 2 continued</li><li>Bus Rapid Transit</li></ul>
Session 4 – Thursday, October 2 Session 5 – Thursday, November 10	Benefit methodology
Session 6 – Thurst 24 November 24	<ul><li>Transit buses</li><li>Traffic signals</li><li>5A</li></ul>
Session 8 – Thursday, December 8 Session 8 – Thursday, December 15	Levy mechanics Transition from current levy Rate and wrap-up



### Thank you!

**Questions & Comments** 

