Welcome

Welcome to the Métis Trail Transportation Planning Study Open House

This Open House is to inform you of this study and provide you with an opportunity for comment.

Please review the display panels and feel free to discuss this study with our staff.



TRANSPORTATION PLANNING STUDY

SHEPARD



Ron







Study Information

Where?

> Métis Trail (formerly 44 Street NE) between 80 Avenue NE and Stoney Trail NE.

What?

- A study to develop a long term plan for the Métis Trail Corridor between 80 Avenue NE and Stoney Trail NE.
- Métis Trail is the transportation spine of the Northeast Calgary Region.
- > It is classified as an Expressway/Freeway in the City of Calgary Transportation System Bylaw.

How?

- Identify roadway alignment and interchange details based on a review of environmental, geotechnical, drainage, and forecasted traffic requirements.
- Analyze current traffic patterns and future traffic projections.

Why?


The purpose of this study was to establish the alignment, functional layout and right-of-way requirements for the roadway.

When?

- June 2006 Project Initiation
- October 2006 Information Session
- November 2006 Open House
- December 2006 Study Completion

Who?

> The City of Calgary Transportation Planning, Earth Tech (Canada) Inc., and Area Developers.



TRANSPORTATION PLANNING STUDY





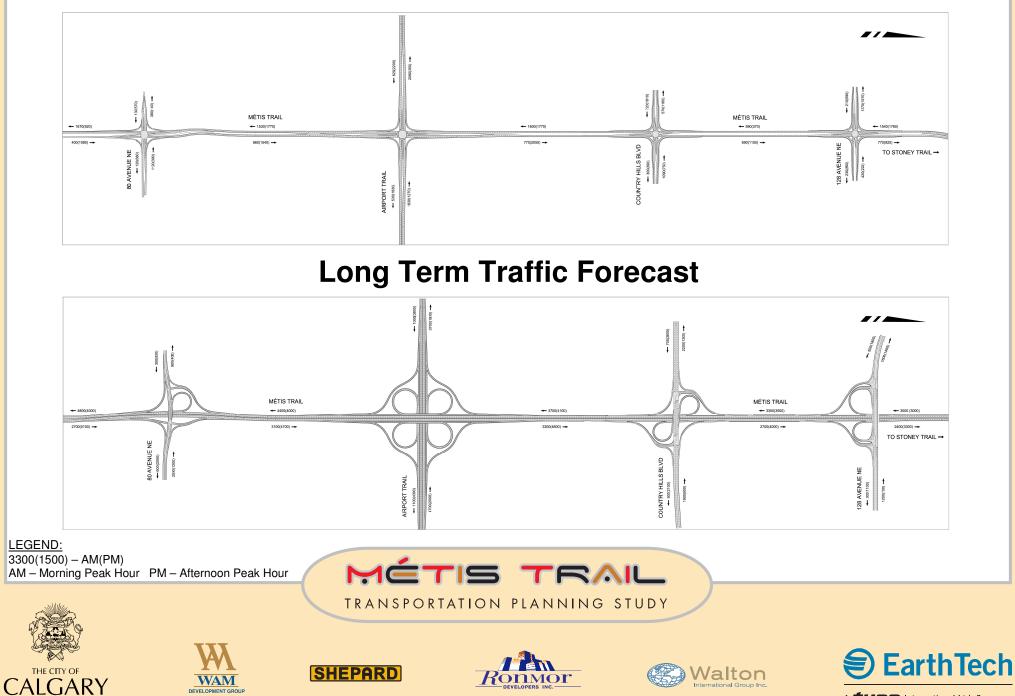






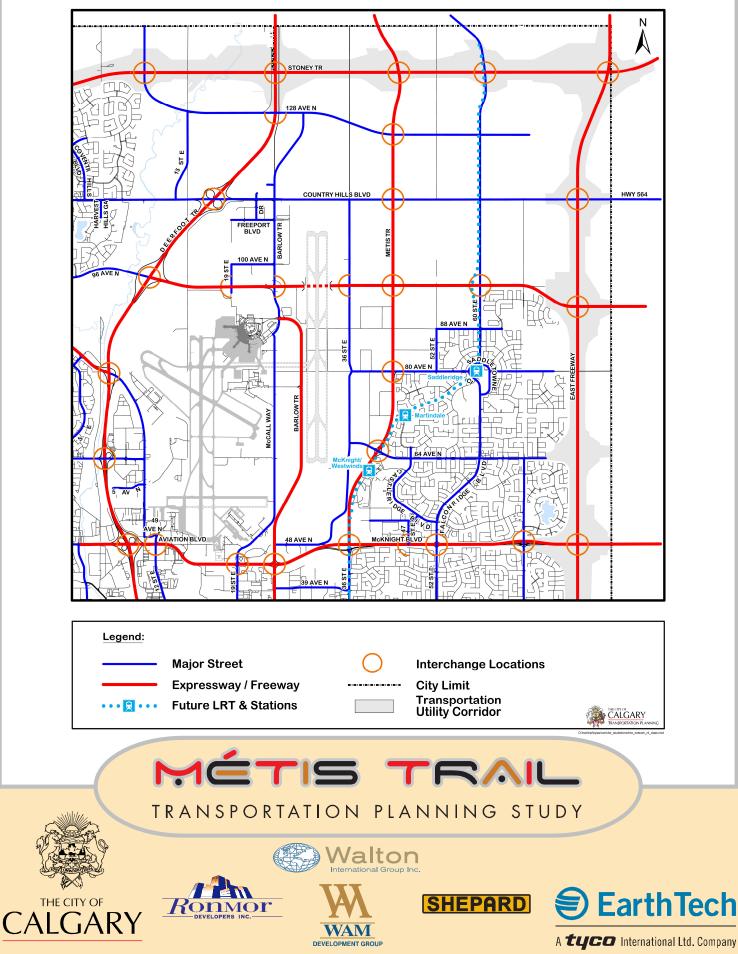


Interim Traffic Forecast



A *tyco* International Ltd. Company

Northeast Network Road Classifications



Thank You

Thank you for attending the Métis Trail Transportation Planning Study Open House

Tell us what you think!

Please give us your written comments on the sheets provided.



TRANSPORTATION PLANNING STUDY



Ron







